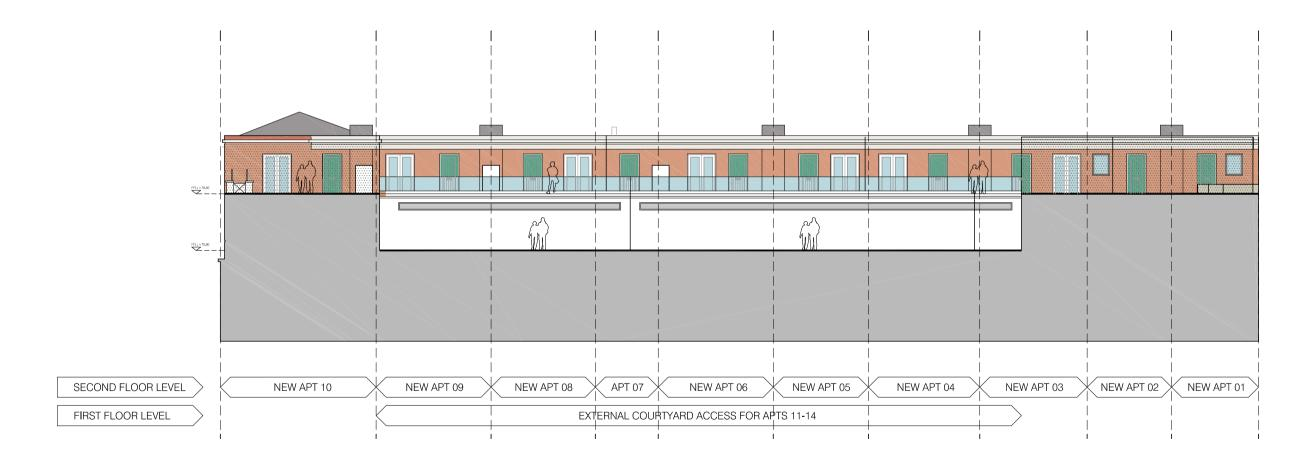
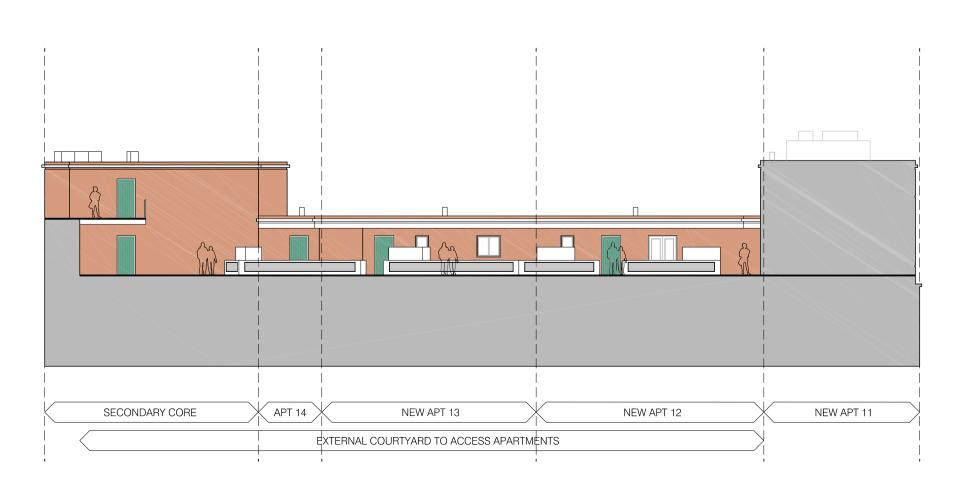




ELEVATION F-F_SOUTH PLAZA_[SCALE 1:200 @ A1]



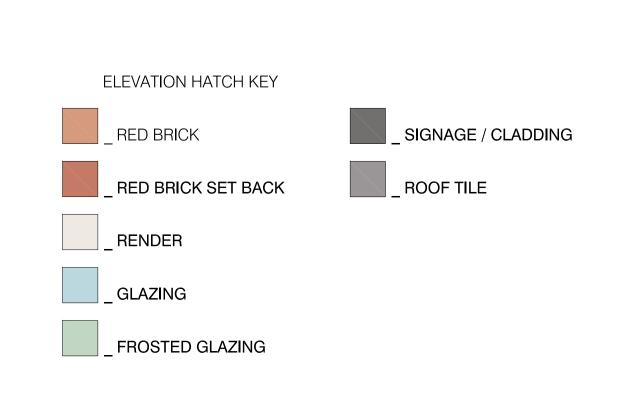
PEACH STREET BUILDING INTERNAL COURTYARD_[SCALE 1:200 @ A1]



PEACH STREET BUILDING INTERNAL COURTYARD_[SCALE 1:200 @ A1]



ELEVATION G-G_WEST PLAZA_[SCALE 1:200 @ A1]



A10 A09 A08 A07 A06	02.12.14 17.11.14 05.11.14 24.10.14 21.10.14	General Update General Amendments General Amendments General Amendments Amended East Plaza	s - Draft s - Draft	DRi DRi DRi DRi DRi	EF EF EF
A05 A04 A03	15.10.14 17.09.14 04.09.14	General Update - De General Update (inc New Scheme Update		DRi DRi DRi	EF EF
A02 A01	10.09.13 08.08.13	General Update Scheme Updates		DSh TD	EF
A00	01.07.13	Drg no. BNY-PD-08-L to from BNY-PD-08-LI		EF	
Rev	Date	Description		By	С
			Ber	юу	,

		hitecture Masterplan	ning Interiors	Grap	hics
	lient				
		N BOWDEN OPMENTS LII	MITED		
			VII I L		
		- · · · · - · · · · - · · · · · · · · ·	VII 1 2 2		
Pi	roject		····		
P	EACH	PLACE DEVI		NT	
P	EACH	PLACE DEVE		NT	
F V	PEACH VOKIN	GHAM		NT	
V	PEACH VOKIN	GHAM 	ELOPME	NT	
V	PEACH VOKIN	GHAM	ELOPME	NT	
F V	PEACH VOKIN	GHAM 	ELOPME	NT	
F V	PEACH VOKIN rawing Title PROPC	GHAM 	ELOPME TONS	NT	
F V	PEACH VOKIN rawing Title PROPC	GHAM 	ELOPME	NT	
F V	PEACH VOKIN rawing Title PROPC rawn By D	GHAM SED ELEVAT	ELOPME TONS Checked By EP Date		
F V	PEACH VOKIN rawing Title PROPC	GHAM SED ELEVAT	ELOPME TIONS Checked By EP		
F V	PEACH VOKIN rawing Title PROPC rawn By D	GHAM SED ELEVAT	ELOPME TONS Checked By EP Date		ision
F V	PEACH VOKIN rawing Title PROPC rawn By D	GHAM SED ELEVAT	ELOPME TIONS Checked By EP Date AUGUST 2	013	
F V D T Si 1	PEACH VOKIN rawing Title PROPC rawn By D cale :200 @ A	GHAM SED ELEVAT To Drawing No. BNY-PD-08	ELOPME TONS Checked By EP Date AUGUST 2	013	
F V D T Si 1	PEACH VOKIN rawing Title PROPC rawn By D cale :200 @ A	GHAM DSED ELEVAT To Drawing No.	ELOPME TONS Checked By EP Date AUGUST 2	013	
FV D T Ss 1 Final title	PEACH VOKIN rawing Title PROPC rawn By D cale :200 @ A	GHAM OSED ELEVAT To Drawing No. BNY-PD-08 PLANNI	ELOPME TONS Checked By EP Date AUGUST 2	013 Rev	

All dimensions to be verified on site. Do not scale this drawing. All discrepancies to be clarified with

retained or disclosed to any unauthorised person, either wholly or in part without written consent of Benoy Ltd.

Ordnance Survey material is used with the permission of The Controller of HMSO, Crown copyright AR 159670.

The CDM hazard management procedures for the Benoy aspects of the design of this project are to be found on the "Benoy – Designer's Hazard Identification and Management Sheet" and/or drawings. The full project design teams comprehensive set of hazard management procedures are available from the Planning Supervisor/Safety Coordinator appointed for the project.